

An Island Community and its Emergency Management Challenges



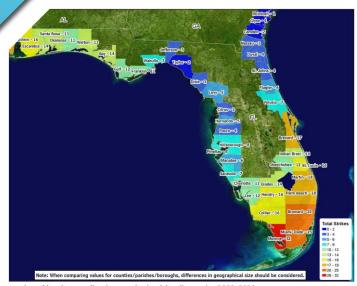




- ► Population 79,000- Daily Tourism surges population to 150,000
  - ► 87% of the County landmass is on the mainland, but represents only six households
- ► 35,000 Households- 20,000+ additional Second Homes/
- ► Median Household income \$42,283

- ▶ US 1 is our only means of vehicle transportation
- ▶ 90% of potable water delivered by a pipeline from mainland to Key West
- Three hospitals One each in Upper, Middle, and Lower Keys
- ▶ Closest Trauma Center is in Miami
- ► Two Electrical Utilities
- Population is equally distributed between Upper, Middle, and Lower Keys
- ▶ No shelters!
- ▶ New Emergency Management Team arrived in 2016

#### CHALLENGES



number of hurricane strikes by counties/parishes/boroughs, 1900-2010




lote: When comparing values for counties/parishes/boroughs, differences in geographical size should be considered.

of major hurricane strikes by counties/parishes/boroughs, 1900-2010 came Experience Levels of Coastal County Populations from Texas to Maine. Jerry D. Jarrell, Paul J. Hebert, and Max Mayfield. August, 1992, with  $\nu$ 


#### HURRICANE REALITY

- Strikes from 1900-2010
- Strikes from 1900-2010





Bridge Failure Reality of the Florida Keys




TOP: RAILROAD WASHOUT 1935/
ISLAMORADA
BOTTOM: BRIDGE WASHOUT- 1960
HURRICANE DONNA- MARATHON



## HURRICANE IRMA 2017







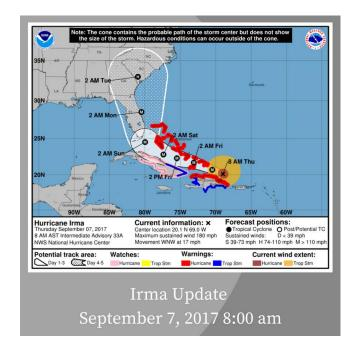




#### HARD DECISIONS

EVACUATION OF THE KEYS
WEDNESDAY SEPTEMBER 06 AT 0700 HRS
72 HOURS BEFORE STORM ARRIVAL





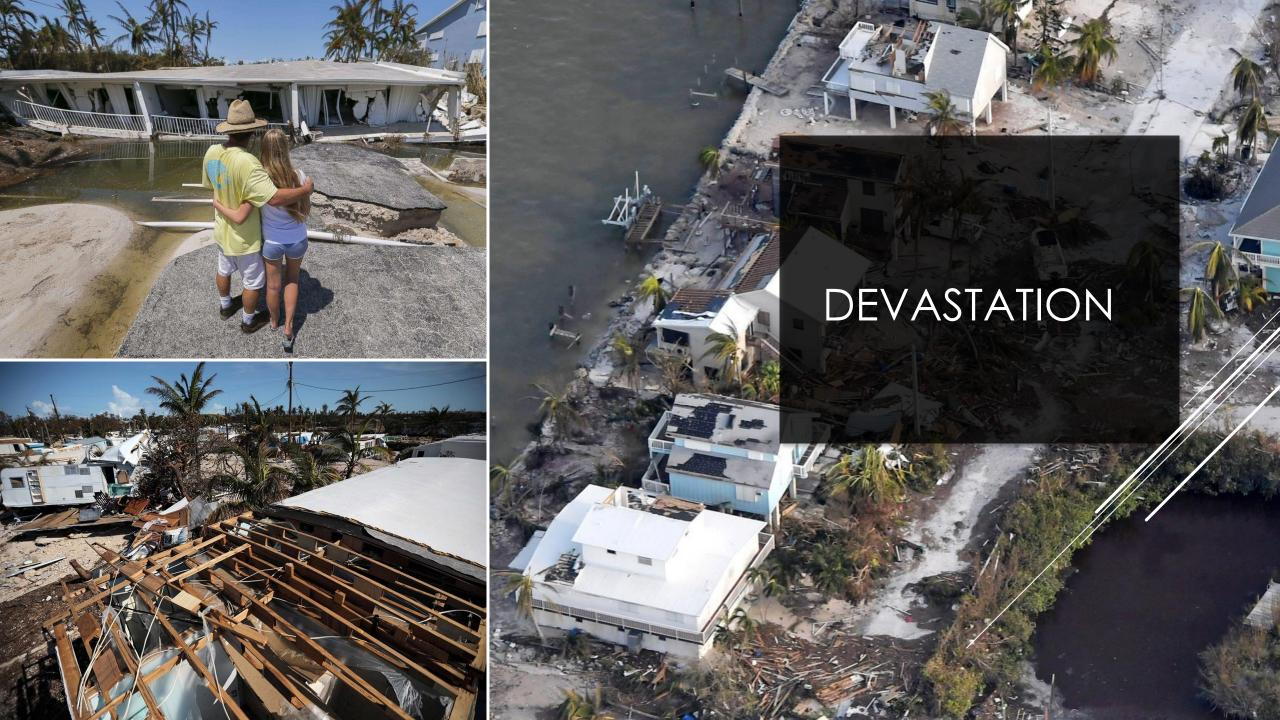
### DECISION TO EVACUATE THE EOC SEPTEMBER 09, 2017



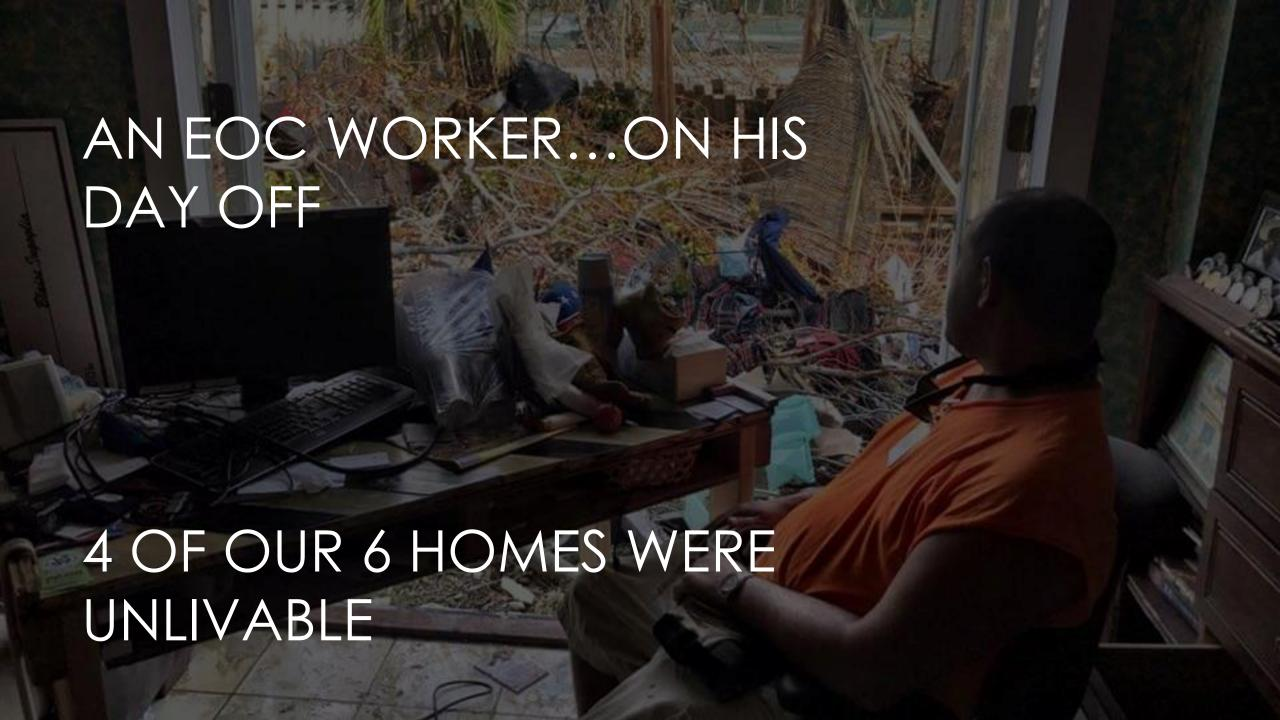
# HURRICANE IRMA 2017 WIND ARRIVAL SATURDAY SEPTEMBER 10- NOOM EYE ARRIVAL SUNDAY SEPTEMBER 11- 0800 HRS





















FINAL THOUGHTS...

**PLANNING** 

**RELATIONSHIPS** 

OVERWHELMING RESPONSE

