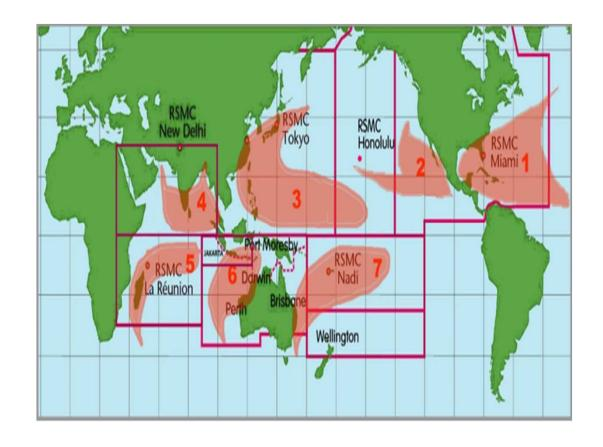
Nauru Met Service



Content

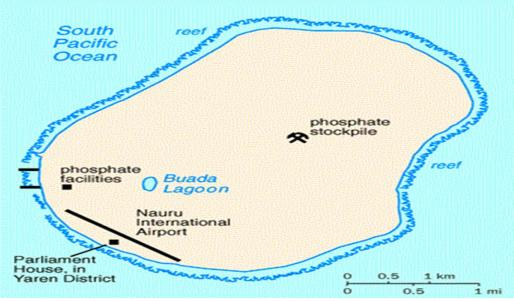
- Geography
- Organization structure
- Natural disaster
- Met duty
- Impact on tropical cyclone
- Challenges



Geography

- Nauru is the smallest island located in the south pacific ocean, isolated island its only 53km south of the equator.
- Coordinate of 0.32 S 166.55 E
- Area: 21 square km
- Elevation: 65m
- Population: (Est) around 12,000
- Coastal line: 30km





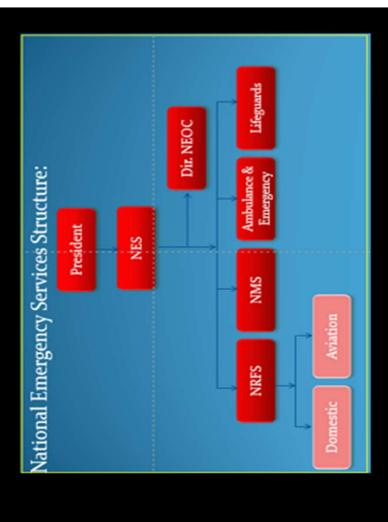
Organization Structure

In May 2015 the government of Nauru approved to create a new department National Emergency Service (NES)

The Secretary for NES report directly to the President of Nauru.


Within NES a Director National Emergency Operation Centre. Under NES department there are four section.

Nauru Rescue fire service Nauru Meteorology Service Nauru Ambulance and Emergency Nauru Lifeguards



Natural disaster

 The influence of the west pacific Monsoon on Nauru generally varies with the phase and strength of the El nino (ENSO) is usually associated with strong El nino event. Being so close to the equator, Nauru does not experience tropical cyclone. Although it is subject to strong winds and sea swell.



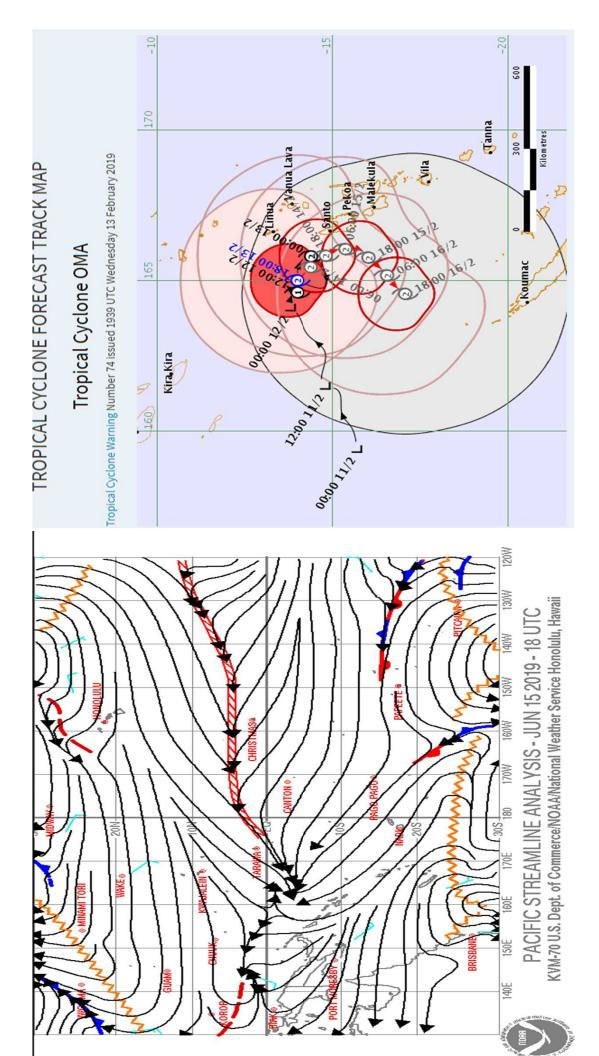
Met Duties

			Na	auru Met	teoro	logy Aeronauti	cal Report	Schedul	e			
	Requir	ement for	W	MO and	ICAO	METAR must be	e report 8h	rs prior	for inco	ming Fligh	nt	
* o= v o												
* EFFECTIVE S	oth September 2	2019										
NAUBIL		SCHEDI II E				ROSTER				ROSTER	Į.	
NAURU AIRLINE FLIGHT SCHEDULE								RAIN FAL	L DATA - MA	X & MIN TEMP	FORECAS1	@ 12P
DAYS	ARRIVING TIME IN	VING TIME INU		DAYS	IN	ОПТ	ON DUTY	DAYS	IN	ON DUTY	IN	ON D
UN - MON	01:50am / 1:25am	•		SUN - MON	5:50pm	FLIGHT DEPART @ AM	GI	MON	9AM	GI	12PM	GI
UE		pm (14:55) / 3:10pm (15:10)		TUE	6:55am		RJ	TUE	9AM	RJ	12PM	GI
VED	12:10pm			WED	4:10am		TW	WED	9AM	TW	12PM	GI
HUR	1:35pm (13:35)			THUR	5:35am		SD	THUR	9AM	SD	12PM	SD
RI		04:05am / 04:10am		THUR - FRI	8:05pm	FLIGHT DEPART @ AM	GI	FRI	9AM	GI	12PM	GI
AT	NO FLIGHT			SAT		NO FLIGHT		SAT	9AM	TW	12PM	SD
								SUN	9AM	TW	12PM FORECAST	SD
			NAURU AIRLINE NAURU AVIATION CONTROL SecNES OPERATION TOWER									
METAR ISSUE:	PORT MORESBY	FIJI MET			NAUR		SecNES	P	NAURU ME	T STAFF CONT	ACT NUMB	ER
METAR ISSUE:	PORT MORESBY Weatheraviation @gmail.com	FUI MET naditcc@met.gov _fi	OPS				SecNES royharris111@g mail.com	NAME	GRAYMEA	T STAFF CONT	ACT NUMB	
	Weatheraviation	naditcc@met.gov	OPS	DPERATION CONTROL@na		TOWER	royharris111@g		l			TIAN 55694
	Weatheraviation @gmail.com	naditcc@met.gov .fj	OPS urua	CONTROL@na		TOWER	royharris111@g	NAME	GRAYMEA	SEBY	RICKY	TIAN
	Weatheraviation @gmail.com	naditcc@met.gov .fi uirement - ANN At aerodromes ti	OPS urua	.CONTROL@na airlines.com.au 3: BASE & RE	GULAT	TOWER c2rn70@gmail.com ION - CHAPTER.4 ghtout 24hrs, METAR shall accordance with regional of	royharris111@g mail.com	NAME	GRAYMEA	SEBY	RICKY	TIAN

Nauru Weather Update

Valid 03rd September 2019 from 12pm to 00am local time

Wind	SW @3 to 7KT Gusting 16KT
Cloud	Partly to cloudy
Pressure	101ohpa
Rain	0.2mm to 3.5mm
Temp	Max 30*c Min 24 *c
RH	78%
Marine	Wave/ height 1.4m southeasterly period
	9sec
	Swell/ 1m southeasterly period 9sec
	slight to moderate seas
	Temperature 30*c
Situation	A trough of low pressure slowly moving
	over Nauru, light to moderate wind flow,
	associated with cloudy period some
	showers. Tonight, possible showers of
	rain.



Challenges

- Nauru met service does not have are weather bulletin website in place yet, therefore our organization are planning to develop and launch our Nauru met service website for the first time.
- Nauru met service also having short staff.
- Building Capacity training.

Thank You Vinaka Tubwa