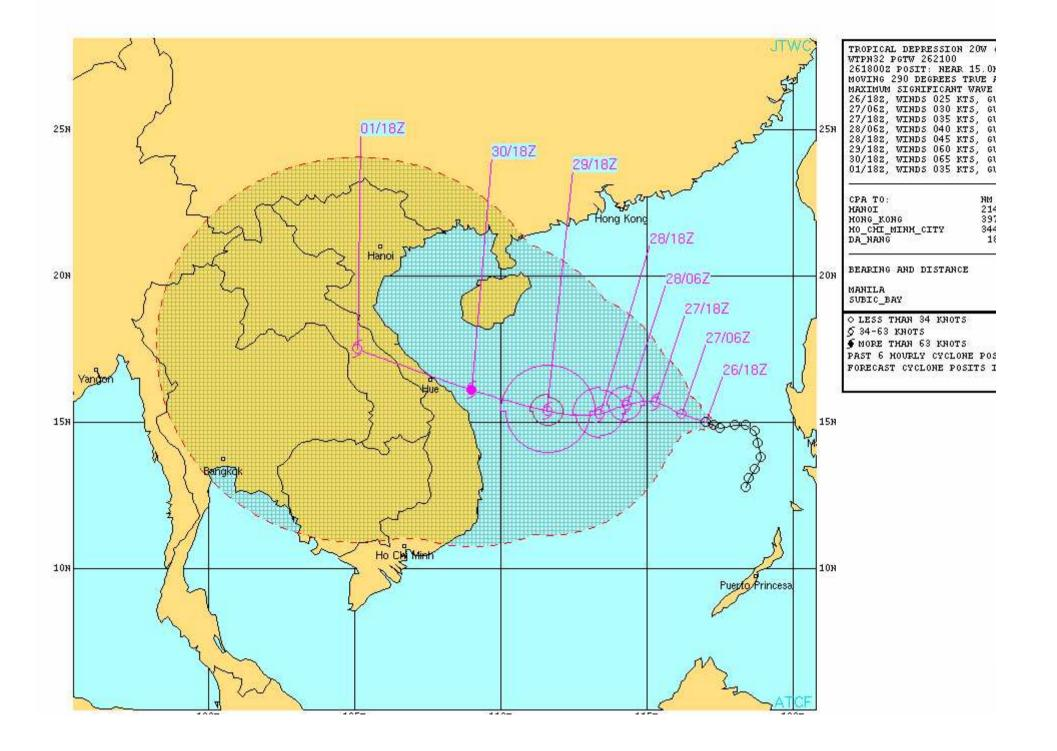
Tropical Cyclone Forecast Exercise

Using Web-ATCF
Or
Slides (alternate)

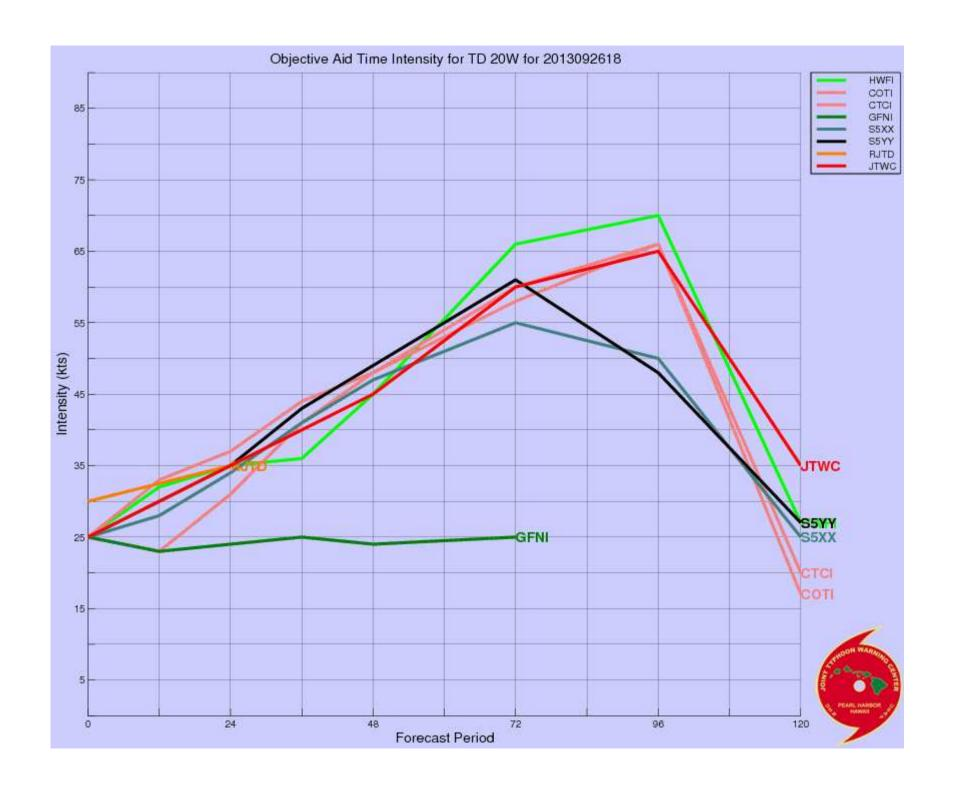
Exercise Overview and Objectives

- Using web-ATCF, determine current besttrack position and intensity
 - Review previous position and intensity
 - Review previous forecast
- Make track and intensity forecast
 - Consider current structure and intensity
 - Consider latest numerical and statisticaldynamical forecast aids
 - Consider last forecast
 - Consider any TC structure, location or intensity issues not covered or addressed by last forecast.

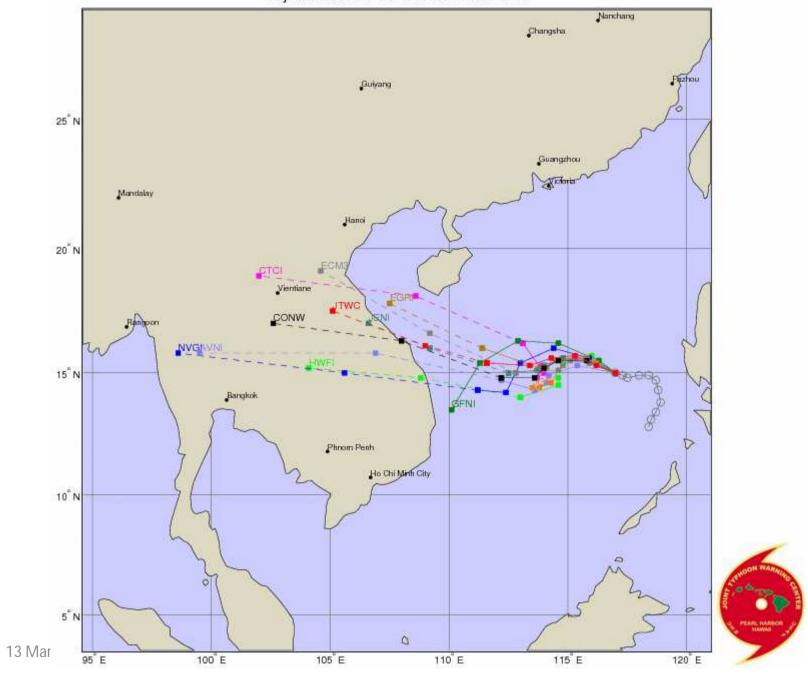


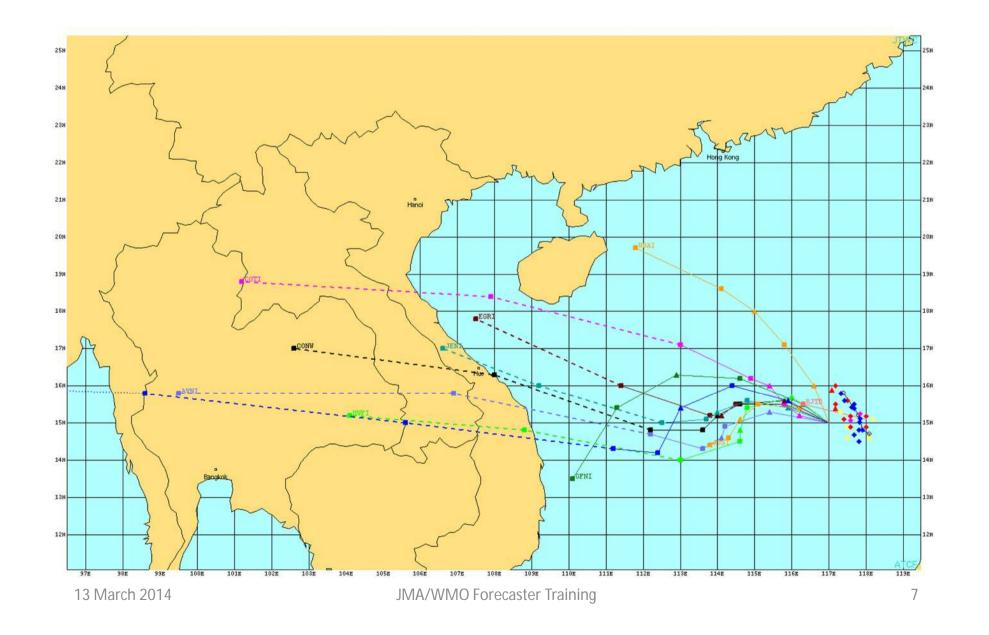
Review Current "Conditions"

- Current water vapor loop
- Current numerical model fields
 - NAVGEM
 - GFS

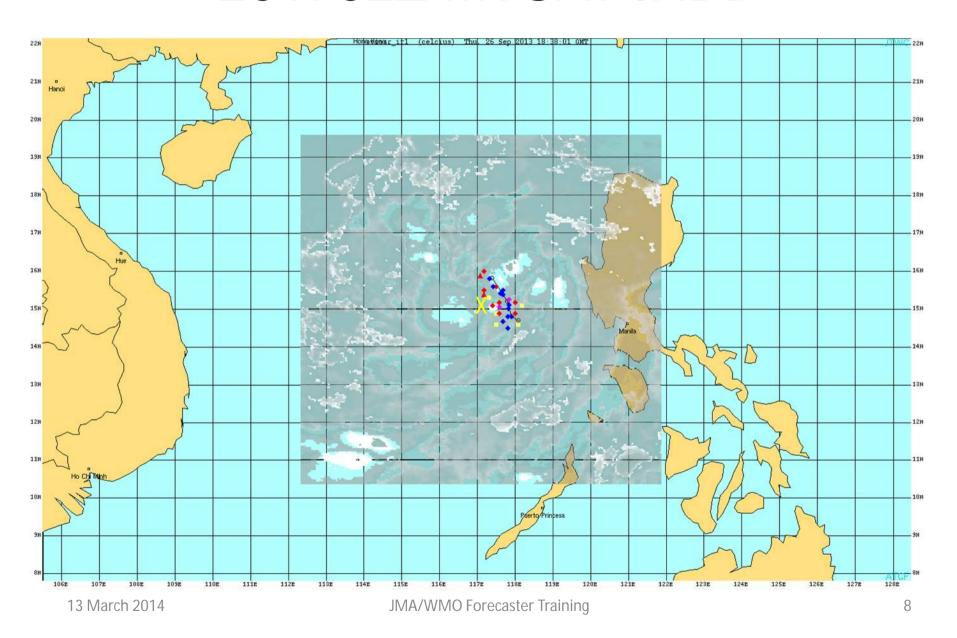


Objective aids for TD 20W for 2013092618

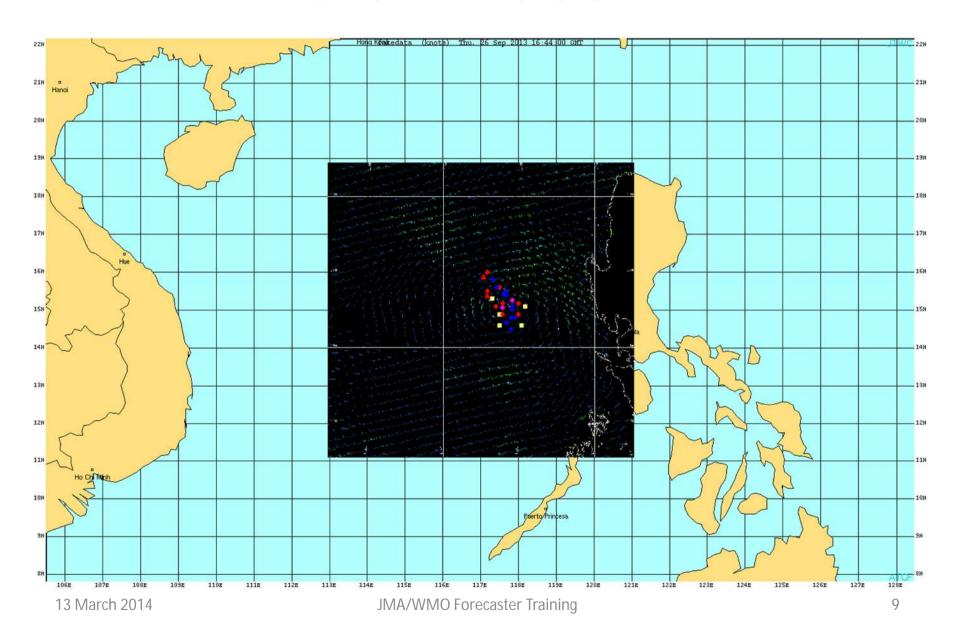




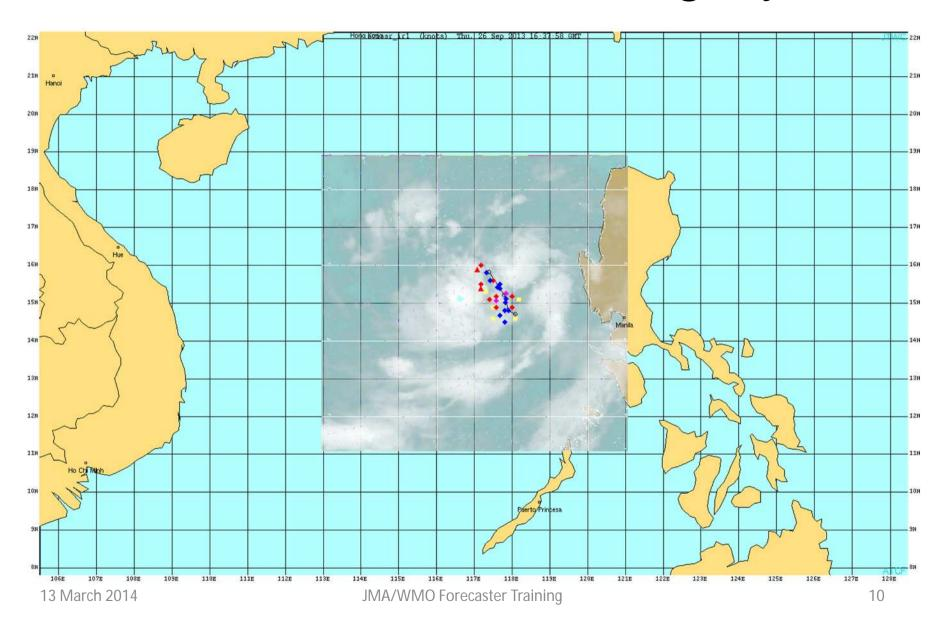
261732Z MTSAT IRBD



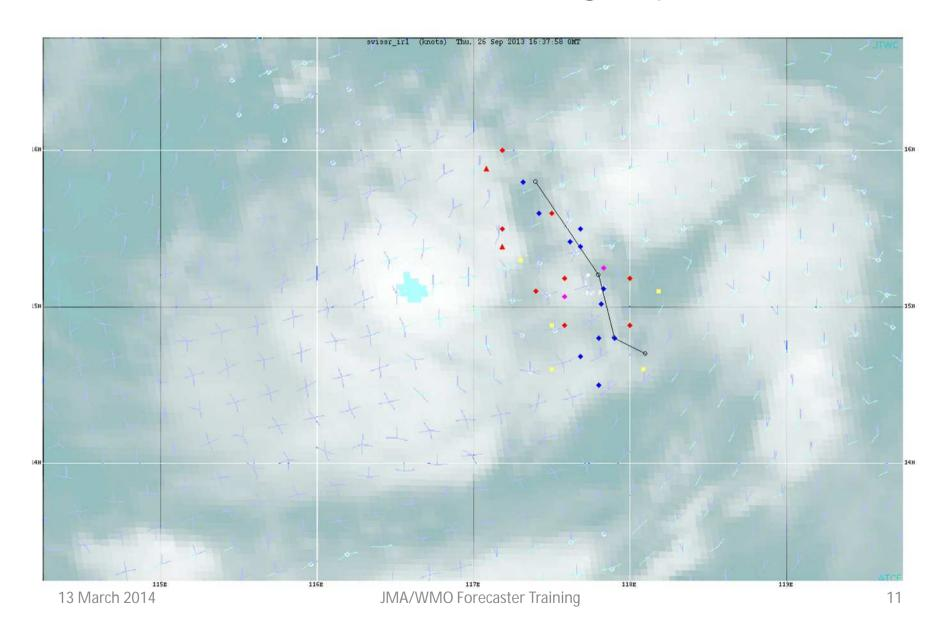
261544Z OSCAT



261544Z OSCAT Ambiguity



261544Z OSCAT Ambiguity Zoomed



JTWC TDO Log

26/18Z: FIRST WARNING

A. 15.0N 117.0E 25 kts. PBO EIR loop and ascat. IBO T1.5 fix from PGTW, KNES, and KJTD. ADL/TQP

B. 15.8N 117.4E 25 kts. PBO 1849Z 2km VIS. IBO 1.5 from all agencies and 1544Z OSCAT. TJM


JTWC TDO Log

26/18Z: FIRST WARNING

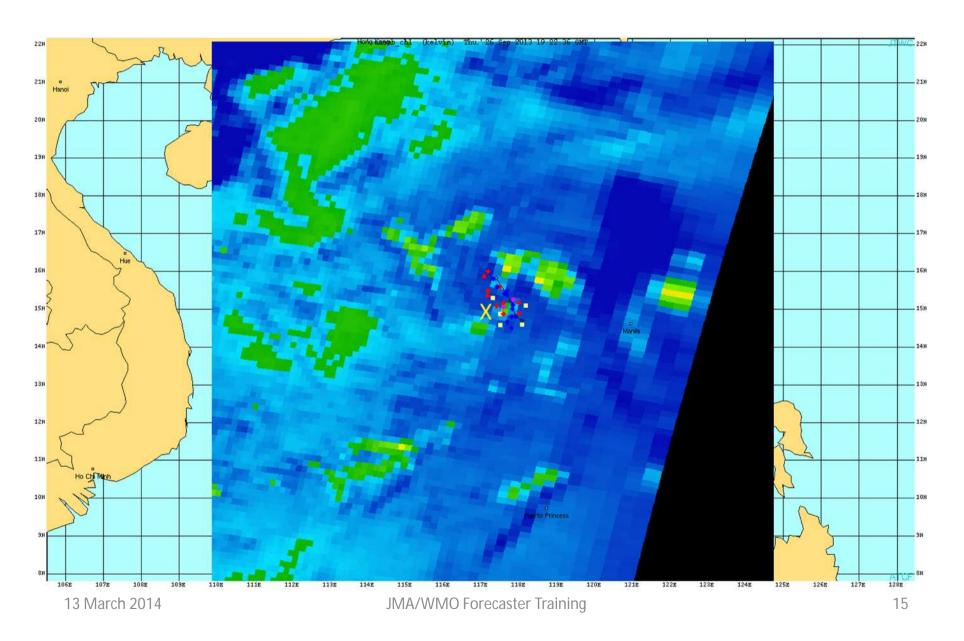
A. 15.0N 117.0E 25 kts. PBO EIR loop and ascat. IBO T1.5 fix from PGTW, KNES, and KJTD. ADL/TQP

B. 15.8N 117.4E 25 kts. PBO 1849Z 2km VIS. IBO 1.5 from all agencies and 1544Z OSCAT. TJM

261849Z DMSP F15 2km VIS



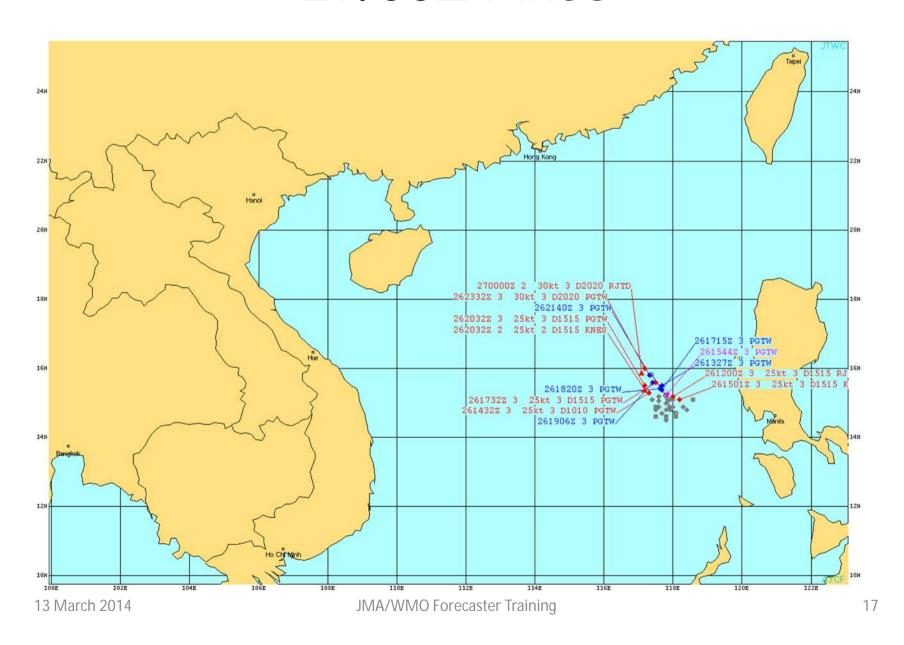
261820Z Noaa19 89H Microwave



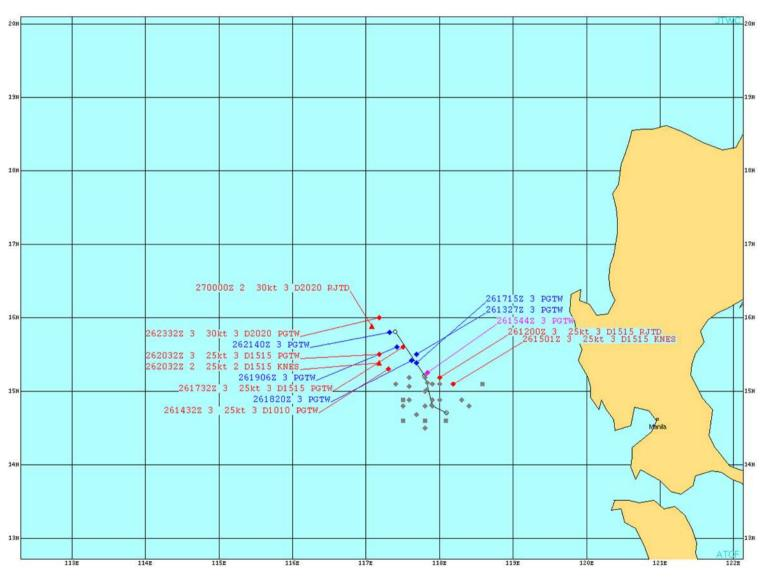
To-do; Major Items

- Determine 00Z position and intensity
- Submit bogus
- Run aids and view
- Determine track forecast
- Determine intensity forecast
- Produce warning message and graphics
-Move to web-atcf, if practical......

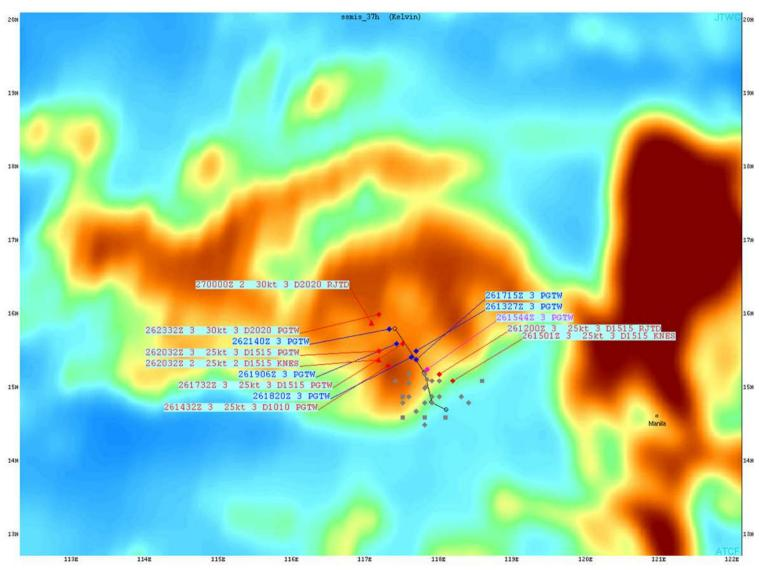
27/00Z Fixes



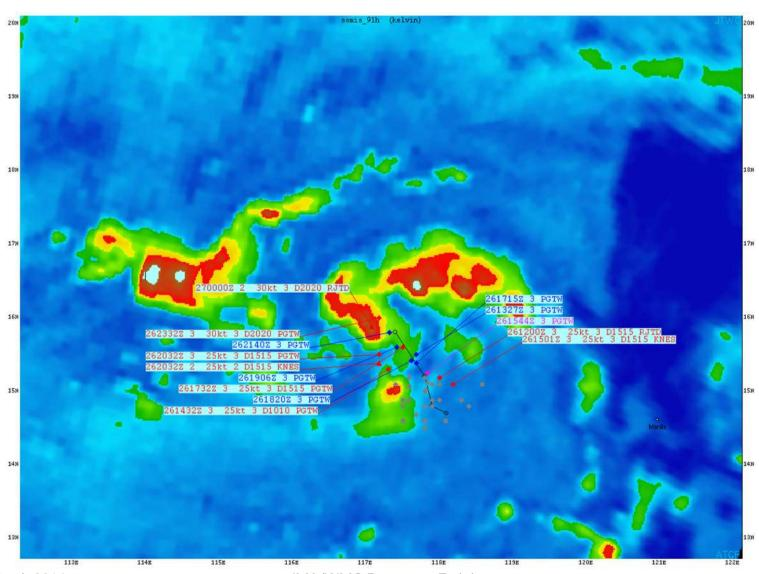
27/00Z Fixes (zoomed)



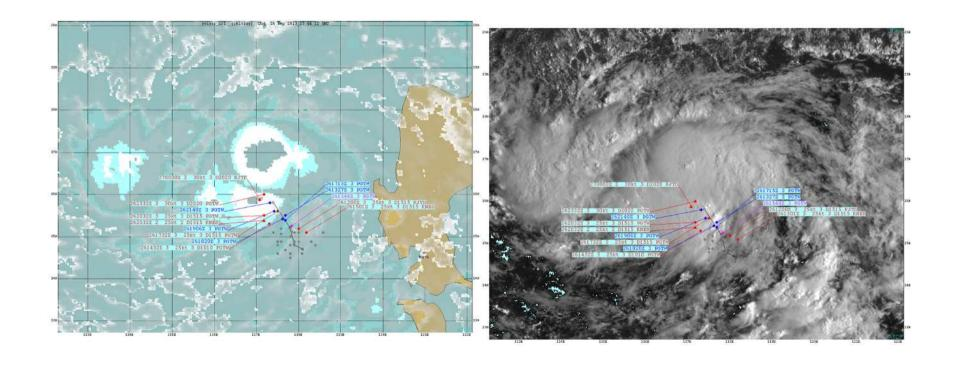
262140Z DMSP SSMIS 37h



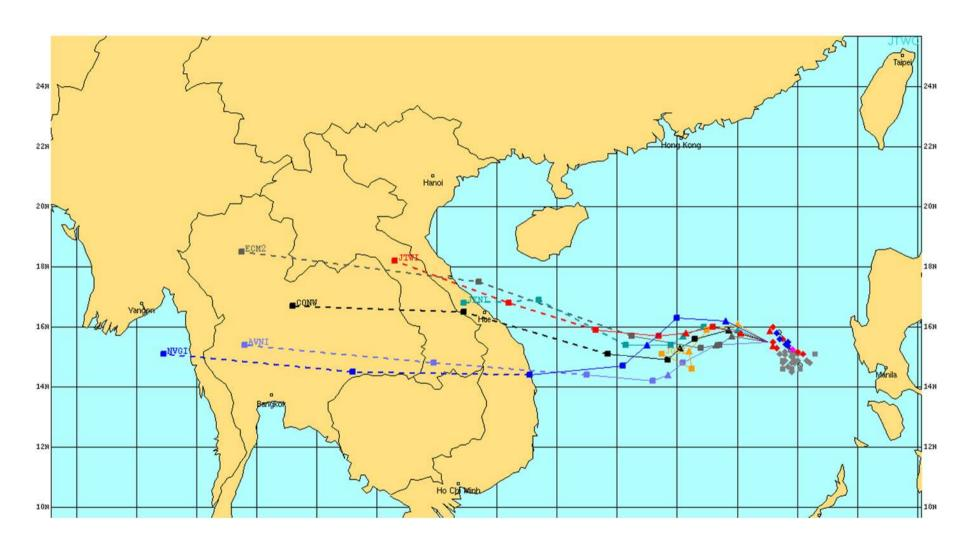
262140Z DMSP SSMIS 91H



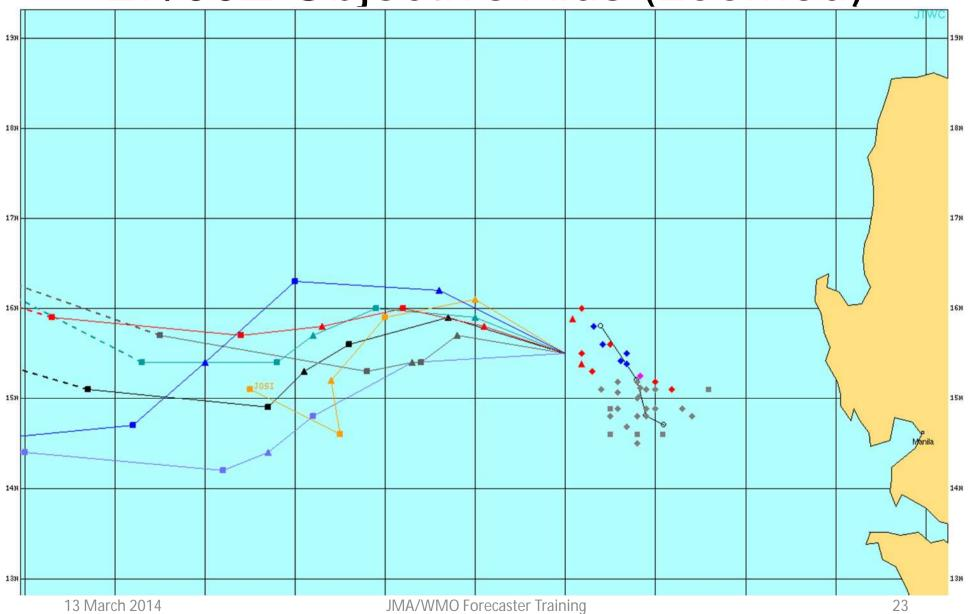
MTSAT 262332Z IR-BD & VIS




27/00Z Objective Aids



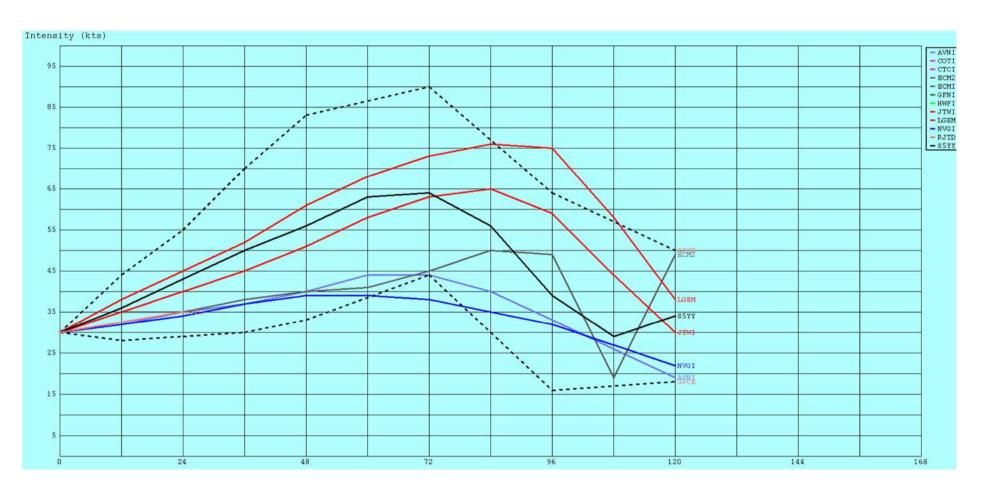
27/00Z Objective Aids (zoomed)



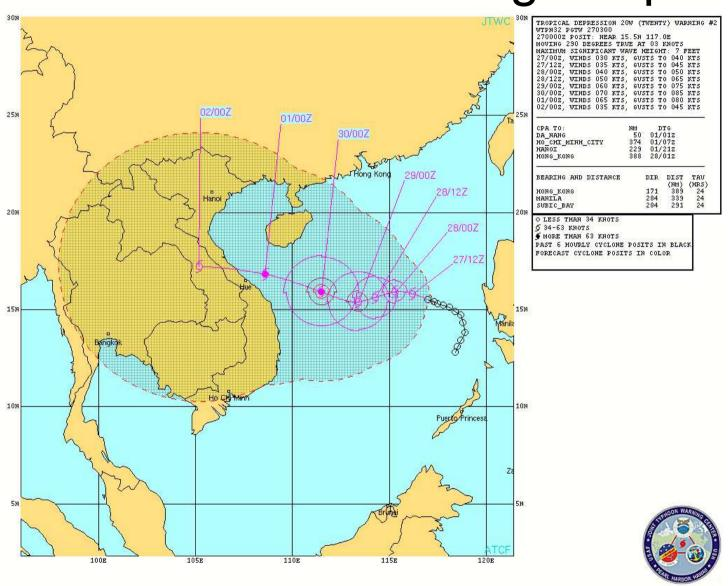
27/00Z Objective Aids



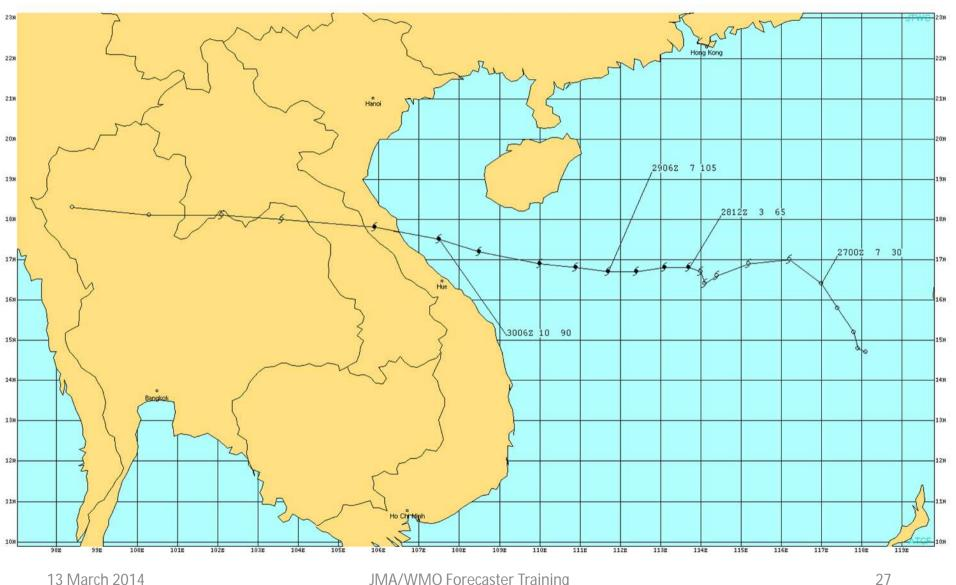
27/00Z Intensity Aids



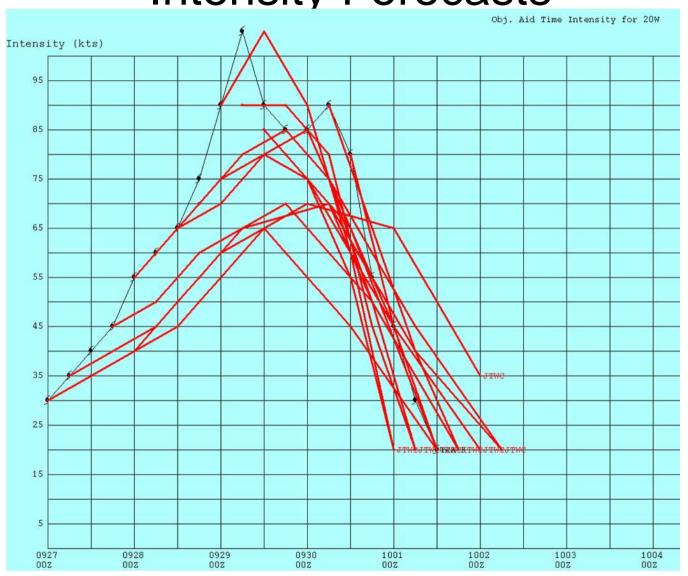
27/00Z JTWC Warning Graphic



TY 20W (WUTIP) Sep 2013



TY 20W Intensity Curve & JTWC Intensity Forecasts



TY 20W Intensity Curve & S5YY Intensity Forecasts

