


Tropical Waves







John Cangialosi and Lixion Avila National Hurricane Center

WMO Region IV Tropical Cyclone Workshop



Outline



- Basic definition
- Schematic diagrams/Interactions
- Operational products/forecasts
- Tools for tracking
- Exercise







* Perturbations / disturbances in the tropical easterlies that typically move from east to west.

* Often seen as inverted troughs of low pressure (inverted-V pattern in satellite imagery). Significant rain producers.

* Convection typically on the east side. Subsidence/clearing on the west side.

* Convection highly modulated by atmospheric moisture, upper level features, topography, etc.

* Develop into tropical cyclones.

* Around 60 tracked per year (little annual variability)



How/where they form

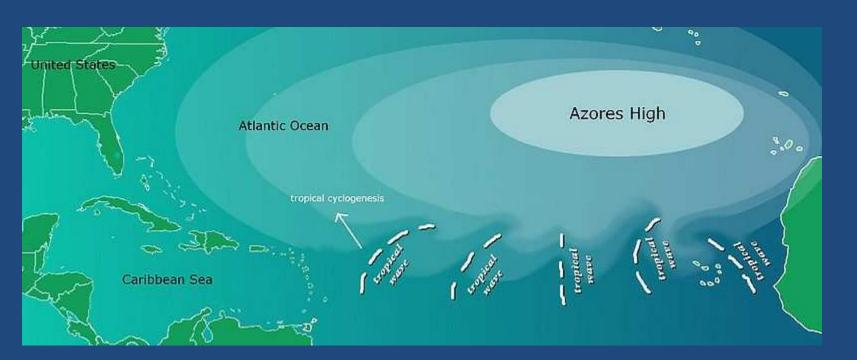


- Generated by an instability (baroclinic-barotropic) of the African easterly jet
- Jet arises as a result of reversed lower tropospheric temperature gradient over west-central north Africa due to extremely warm temperatures over the Sahara Desert and substantially cooler temperatures along the coast of Guinea.





Typical Synoptic Setup

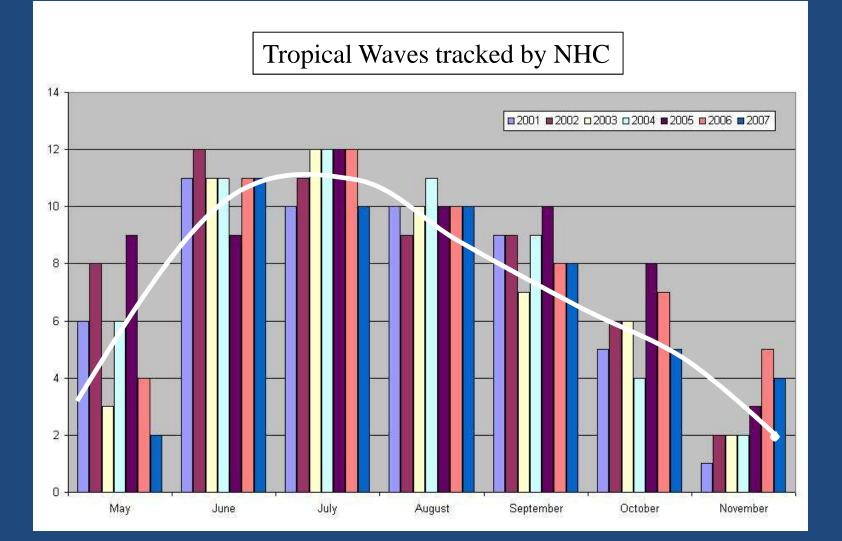


Tropical waves/African easterly waves move westward within the trade wind flow south of the Bermuda-Azores high



Frequency by month






Tropical wave activity in terms of numbers is highest June-August



Schematic diagrams

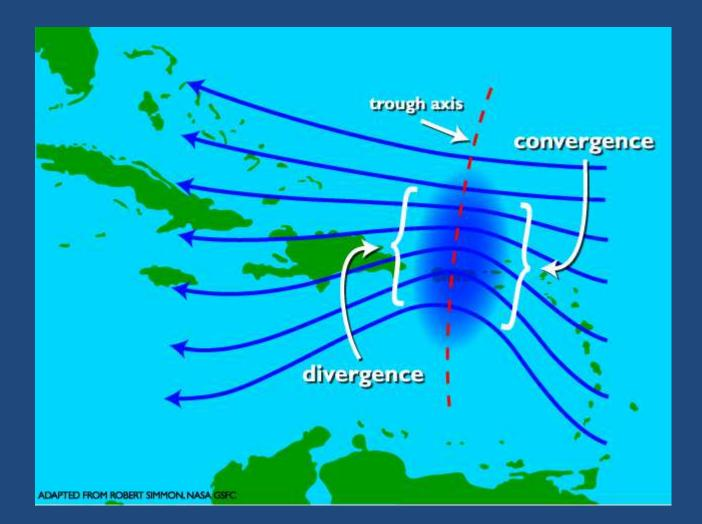




Classic inverted V-shape near the eastern Caribbean













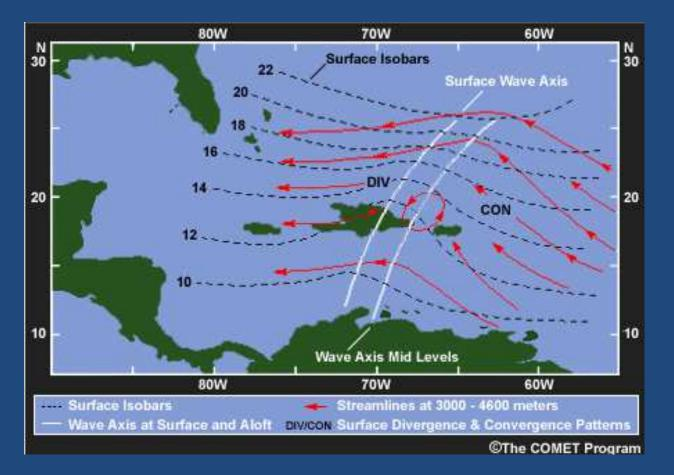
Do waves tilt with height?

At what pressure level is the maximum amplitude?



Schematic diagram

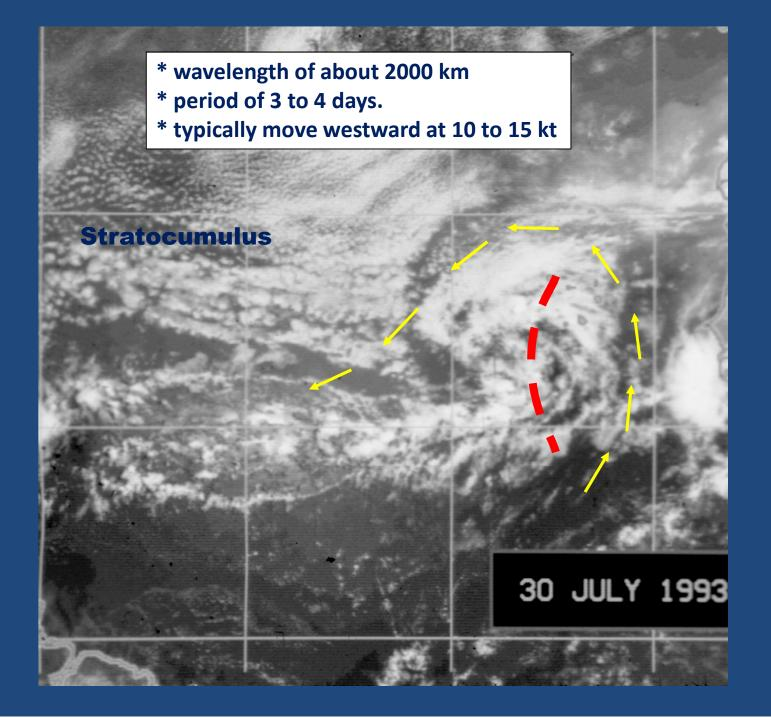




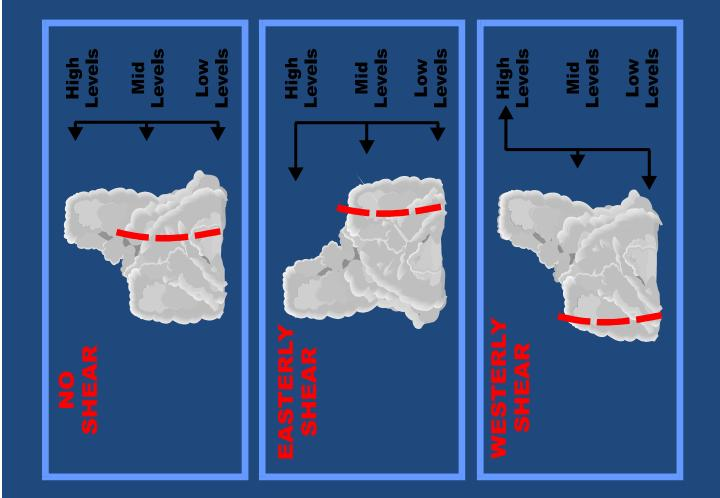
- Notice eastward slope will height
- Maximum amplitude is around 700 mb







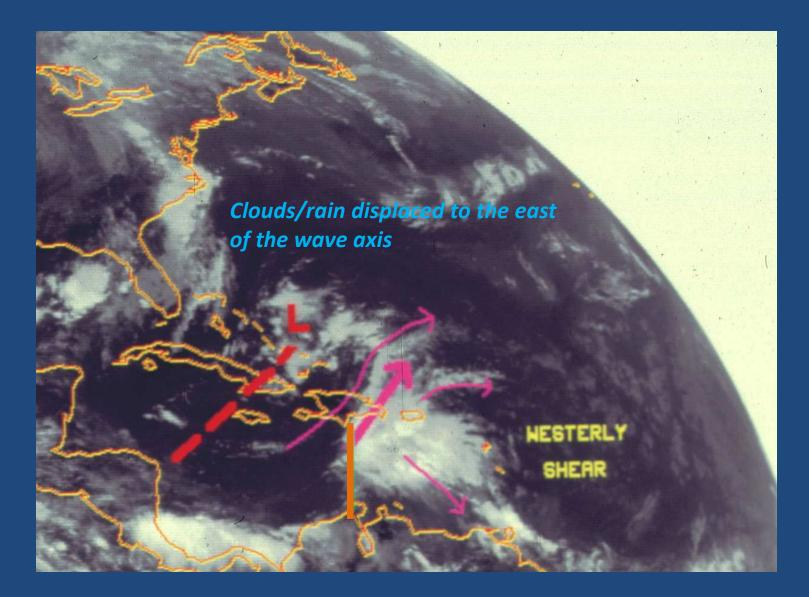










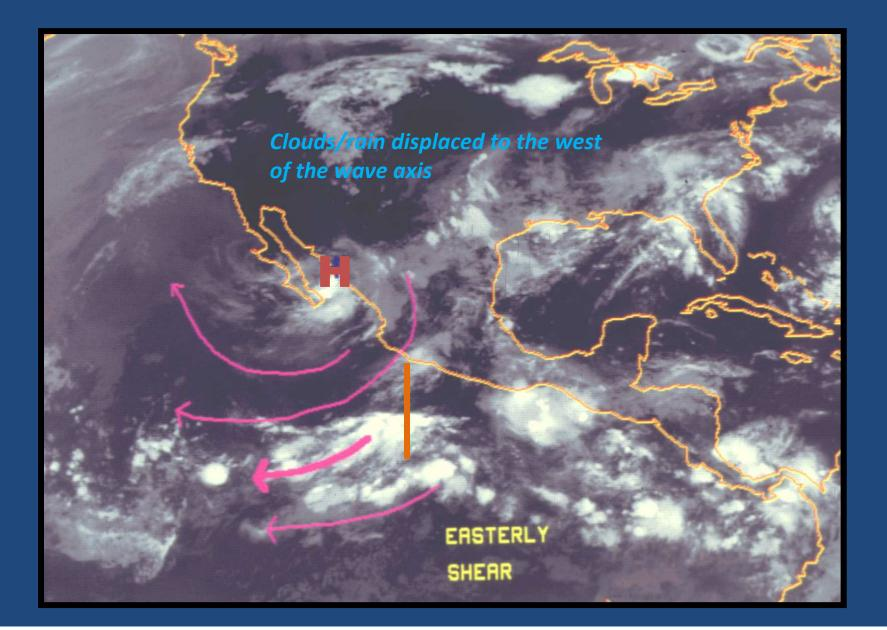






Waves in Easterly Shear

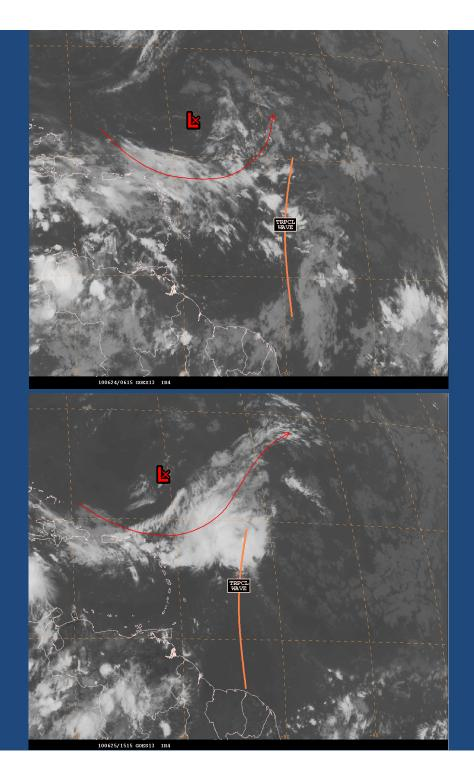


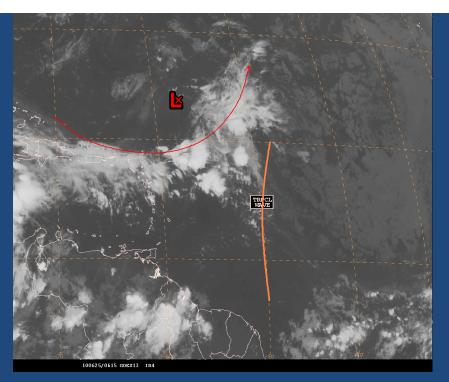






What happens when tropical waves interact with upper-level lows and troughs?

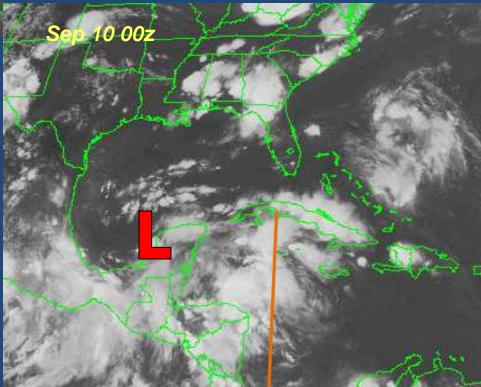




Although interaction with upper-level lows are unfavorable for tropical cyclogenesis, it can often induce heavy rainfall.



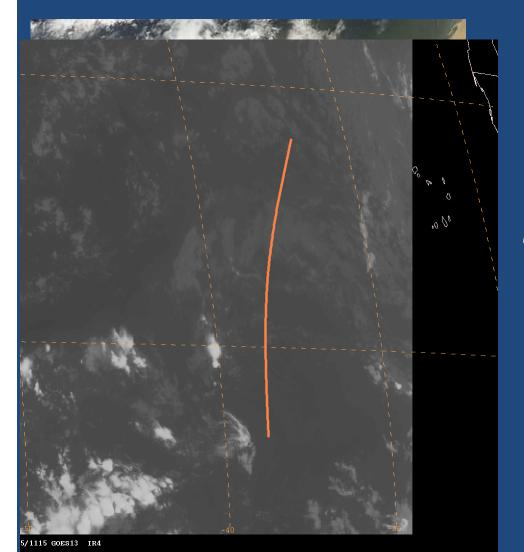
Sea-breeze convergence, upslope flows, and afternoon heating can cause convection to become chaotic and difficult to predict.





Saharan Air Layer






Very dry/warm air in the low-mid levels of the atmosphere limits convection.



Saharan Air Layer





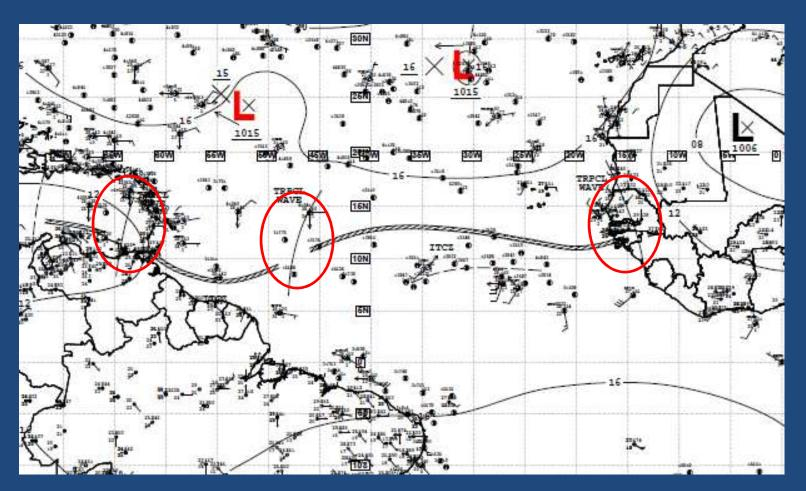
Tool to help track the strength and position of the SAL





NHC Products

TAFB products: Surface Analysis



Analyze current positions



TAFB products: Tropical Weather Discussion



TROPICAL WEATHER DISCUSSION FOR NORTH AMERICA...CENTRAL AMERICA...GULF OF MEXICO...CARIBBEAN SEA...NORTHERN SECTIONS OF SOUTH AMERICA...AND ATLANTIC OCEAN TO THE AFRICAN COAST FROM THE EQUATOR TO 32N. THE FOLLOWING INFORMATION IS BASED ON SATELLITE IMAGERY...METEOROLOGICAL ANALYSIS...WEATHER OBSERVATIONS...AND RADAR.

BASED ON 1800 UTC SURFACE ANALYSIS AND SATELLITE IMAGERY THROUGH 2315 UTC.

... TROPICAL WAVES...

A TROPICAL WAVE IS ALONG 32W S OF 17N MOVING W NEAR 13 KT. THIS WAVE COINCIDES WITH A DEEP LAYER MOISTURE MAXIMUM OBSERVED IN TOTAL PRECIPITABLE WATER IMAGERY. ISOLATED MODERATE CONVECTION IS FROM 13N-15N BETWEEN 30W-34W.

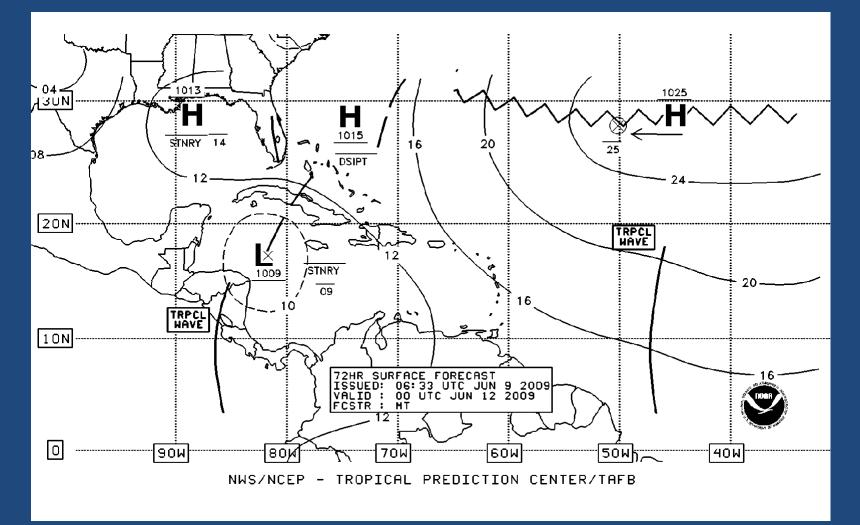
A TROPICAL WAVE IS ALONG 49W S OF 14N MOVING W NEAR 18 KT. THIS WAVE REMAINS ON THE LEADING EDGE OF DRY SAHARAN AIR AND DUST INHIBITING DEEP CONVECTION ALONG THE WAVE AXIS. HOWEVER... SCATTERED SHOWERS ARE FROM 10N-12N BETWEEN 46W-50W.

A TROPICAL WAVE IS ALONG 66W S OF 18N MOVING W NEAR 15 KT. THIS WAVE COINCIDES WITH A DEEP LAYER MOISTURE MAXIMUM THAT STRETCHES NWD INTO THE SW NORTH ATLC DUE TO AN UPPER LEVEL LOW CENTERED NEAR 23N67W. INTERACTIONS BETWEEN THE TROPICAL WAVE AND UPPER LEVEL LOW ARE PRODUCING SCATTERED SHOWERS AND ISOLATED MODERATE CONVECTION FROM 10N-19N BETWEEN 60W-70W.

A TROPICAL WAVE IS ALONG 82W S OF 21N MOVING W NEAR 15 KT. THIS WAVE LIES IN A BROAD AREA OF DEEP LAYER MOISTURE OBSERVED IN TOTAL PRECIPITABLE WATER IMAGERY. THIS WAVE CONTINUES MOVING BENEATH A DIFFLUENT PATTERN ALOFT ENHANCING SCATTERED MODERATE CONVECTION OVER THE SW CARIBBEAN S OF 12N AND ACROSS PANAMA AND COSTA RICA. ALSO SCATTERED MODERATE/ISOLATED STRONG CONVECTION IS OVER THE NW CARIBBEAN N OF 18N BETWEEN 80W-89W...INCLUDING CORTIONS OF WRN CUBA AND THE YUCATAN PENINSULA.

Discussion of tropical waves

TAFB products: graphical forecast

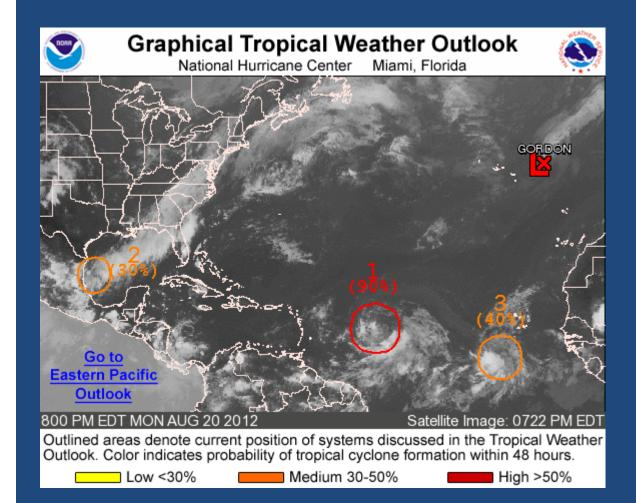


Predict future positions: 24h, 48h, and 72h



Tropical Weather Outlook





Approximately 60 % of Atlantic tropical cyclones and 85 % of major hurricanes originate from tropical waves





What is more important for tropical cyclogenesis?

(a) the wave structure(b) the environment





Hopsch, Thorncroft, and Tyle (2009)

Very little different in structure between developing and non-developing waves






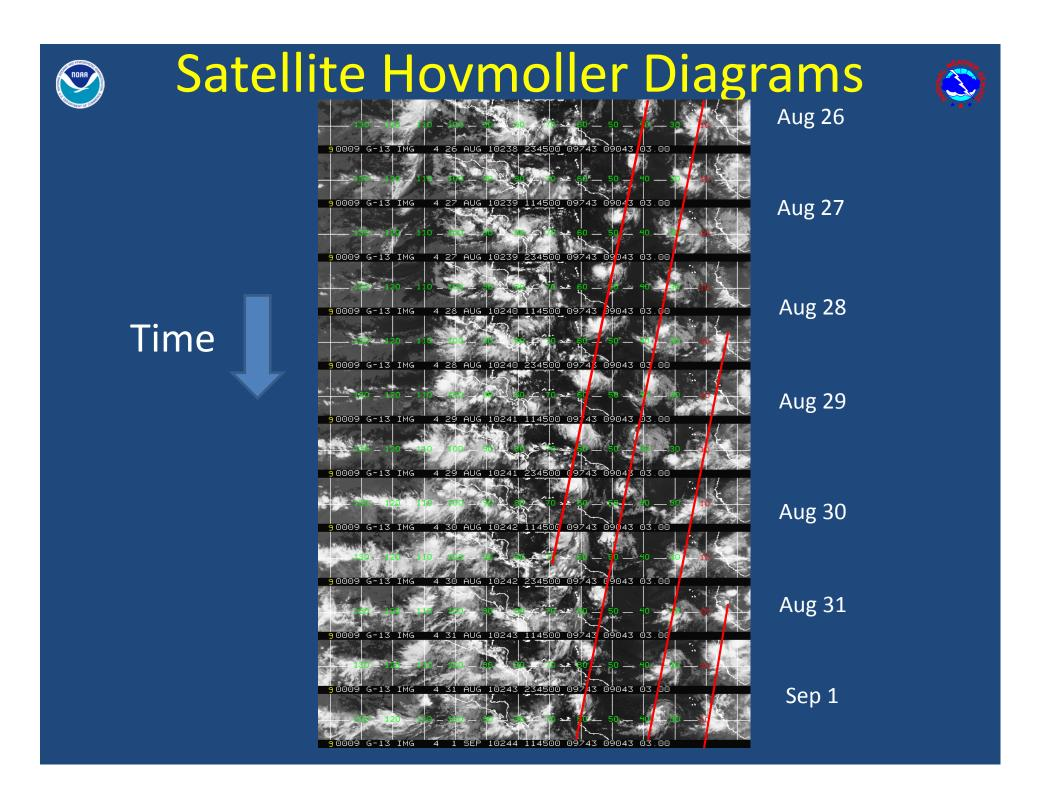
Tools to track tropical waves



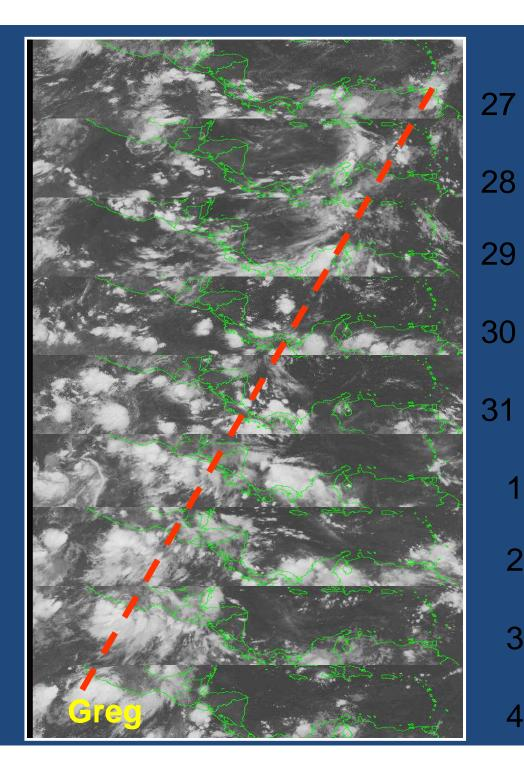


Satellite Imagery










MOLUTA SERVICE



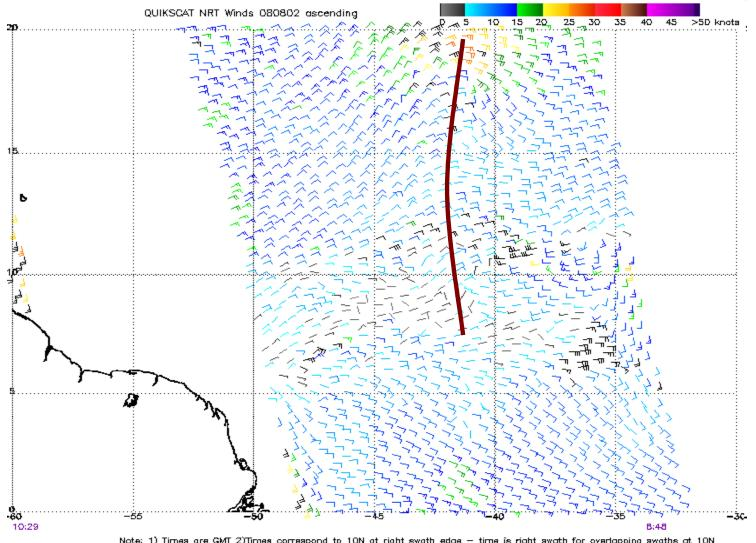
Surface Observations











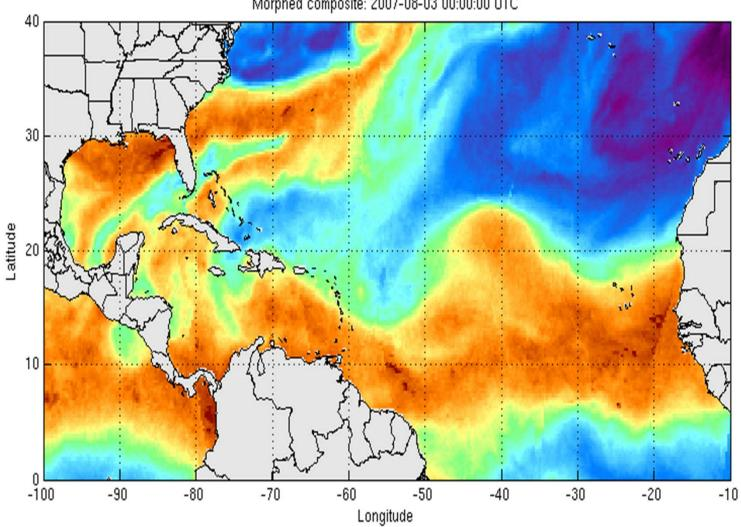
Note: 1) Times are GMT 2)Times correspond to 10N at right swath edge — time is right swath for overlapping swaths at 10N 3)Data buffer is 24 hrs for D80802 4)Black barbs indicate possible rain contamination NOA4/NESDIS/Office of Research and Applications



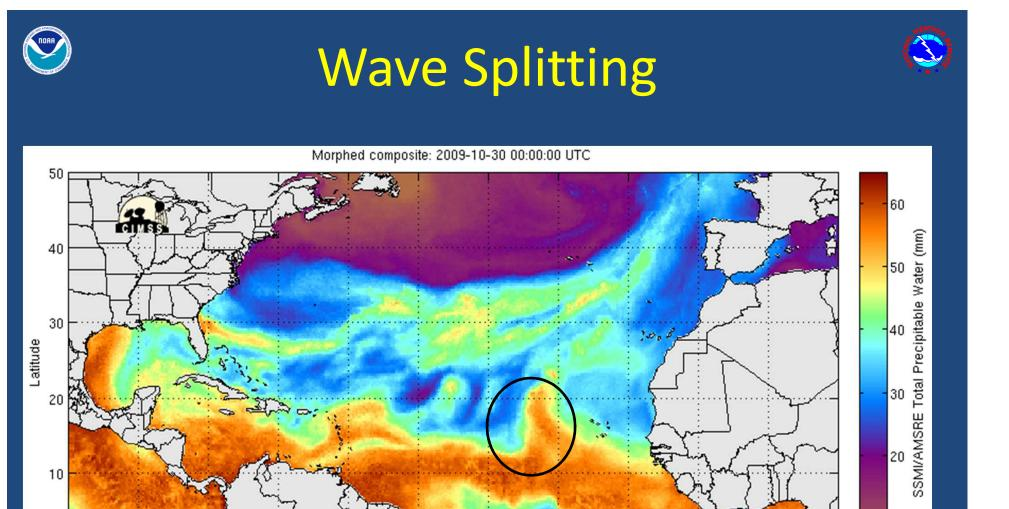




Total Precipitable Water



Morphed composite: 2007-08-03 00:00:00 UTC



10

10

0

The northern portion of the wave often fractures but the southern extension continues moving westward

-40

-30

-20

-10

-50

Longitude

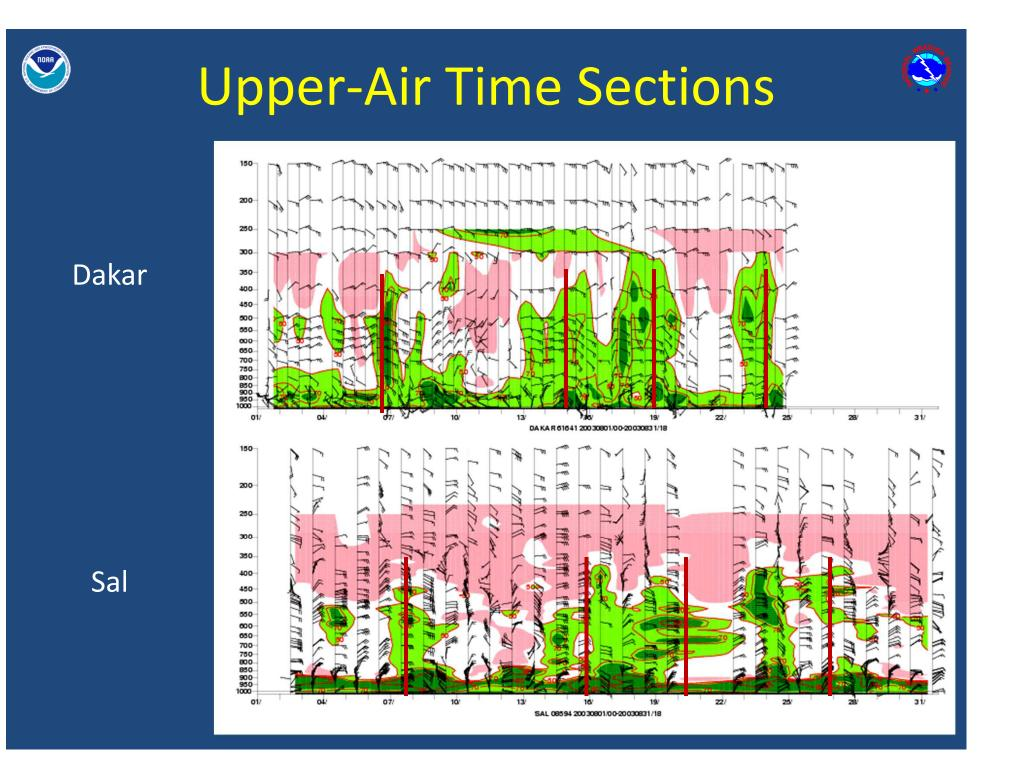
-100

-90

-80

-70


-60



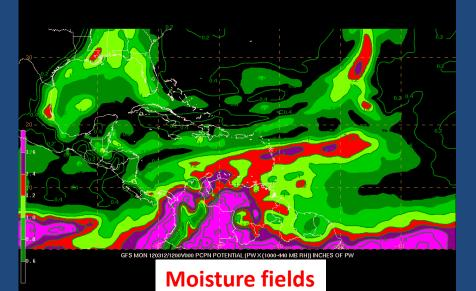


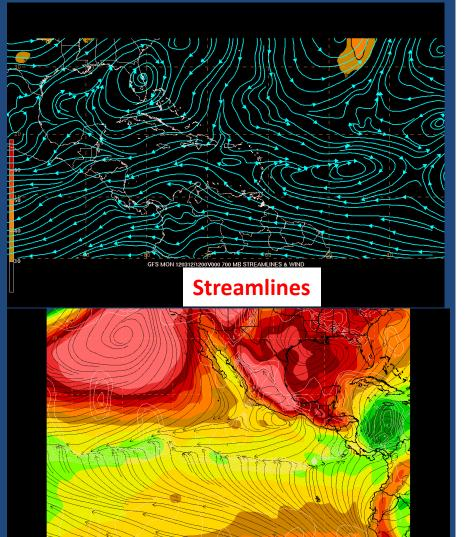
Models





Relative vorticity



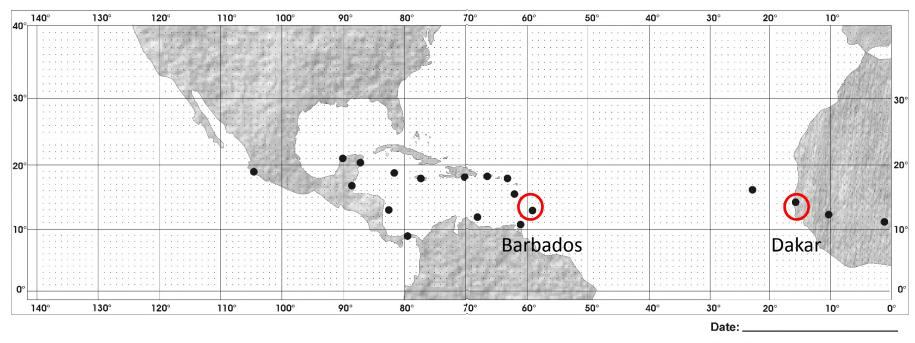


Sea Level Pressure

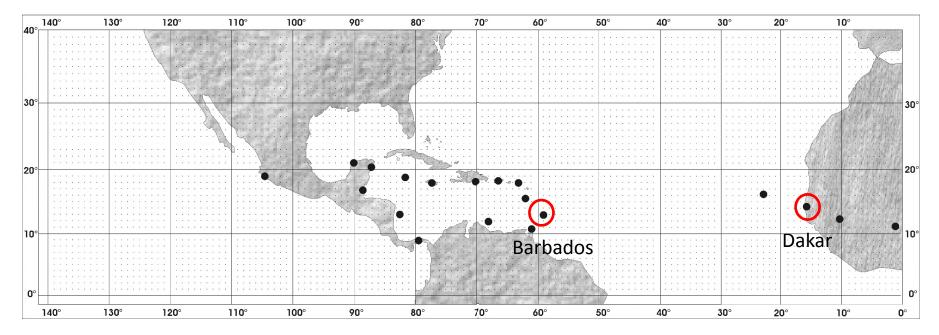
ITCZ_GFS SAT 101009/06000000 10m AGL STR ITCZ_GFS SAT 101009/06000000 HSLP EXERCISE

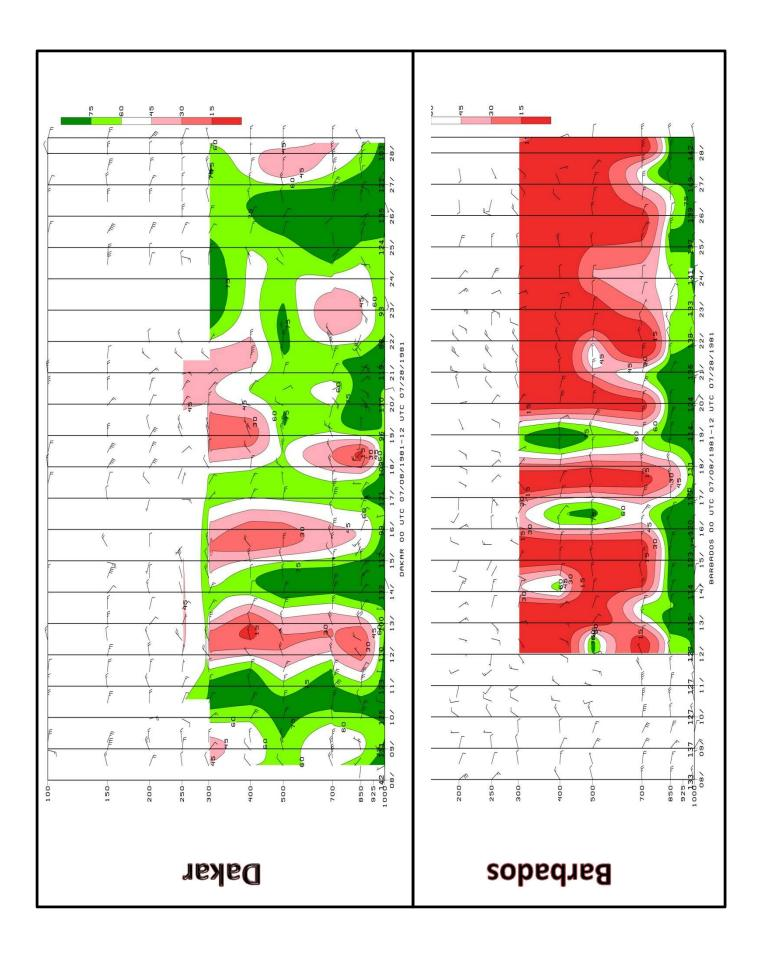
Date: _____

Wave Number: _____



Wave Number: ____





July 13, 1981 1600 UTC



July 14, 1981 1600 UTC



July 18, 1981 1600 UTC







July 15, 1981 1600 UTC

July 16, 1981 1600 UTC




July 20, 1981 1600 UTC



July 21, 1981 1600 UTC



July 22, 1981 1600 UTC







July 24, 1981 1600 UTC



Date:

Wave Number: ____

