# The Perfect Forecast

Relaying Critical Hurricane Information





### What is critical **HURRICANE** information?





# Yesterday's technology



# Yesterday's technology



## Yesterday's technology



# Personal computers today



## FEMA/NHC Coordination

#### HURRICANE LIAISON TEAM Overview



#### **BACKGROUND**

- Initial idea in the early 1990s
- Proven during response to the 1995 Hurricane Season Erin and Opal
- Formalized in 1996
   Request from Governor of Florida to FEMA and NHC Director

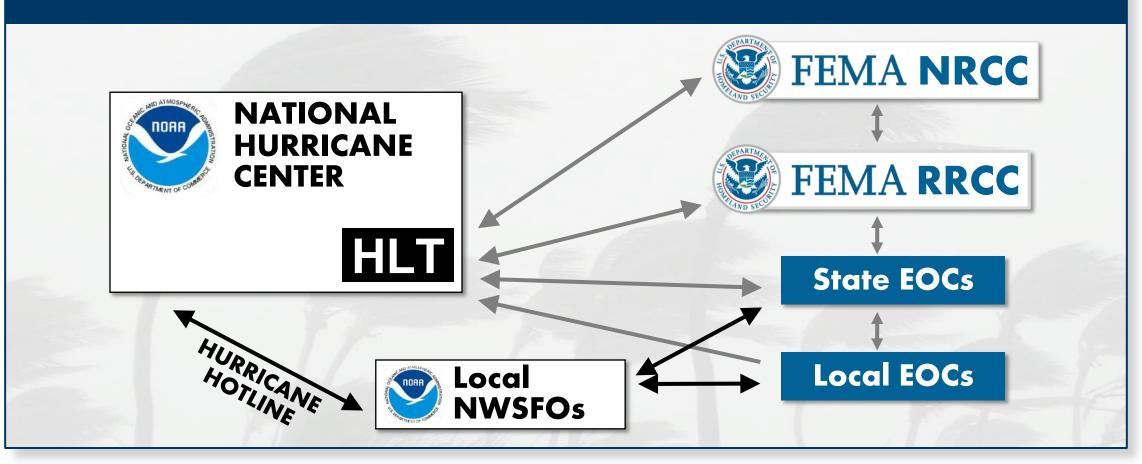


HLT Deployment (circa 1998) – pictured Kent Baxter (R6), Bill Massey (R4), Bruce Swiren (R2), Eric Gentry (Florida), Tim Putprush (IT) and Rhonda Orndoff (IT)

### FEMA/NHC Coordination

### HURRICANE LIAISON TEAM Communication Flowchart






### FEMA/NHC Coordination

#### HURRICANE LIAISON TEAM Overview



#### **RESPONSIBILITIES**

- Provide real-time interpretation, assessment and guidance;
  - Integrating and applying NHC forecasts with State and local response – evacuation plans
- Provide a forum for emergency managers to ask questions,
  - Reinforce decisions;
  - Assist with correct use of NHC forecasts and predictive modeling



### FEMA/NHC Coordination

#### HURRICANE LIAISON TEAM Overview



#### **RESPONSIBILITIES**

- Facilitate two-way communications
  - Between the NHC and EMs
  - Common forecast picture
  - Relay EM issues to improve NWS/NHC messaging
- Provide NHC visibility on State and local protective actions
  - Improve messaging



Hurricane Irma Briefing, September 8, 2017 National Hurricane Center in Miami


### FEMA/NHC Coordination



## FEMA Video Briefings



## FEMA Video Briefings



# **NWS/State Briefings**

### **Situation Assessment**

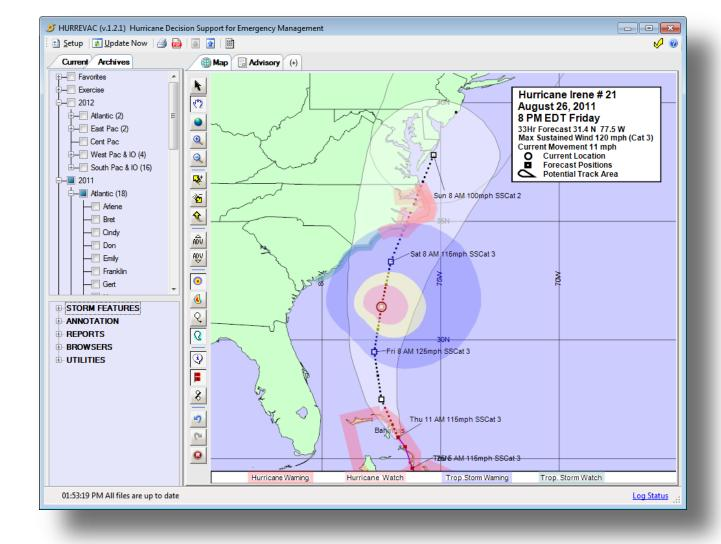
Status → What?

Impact → So What?

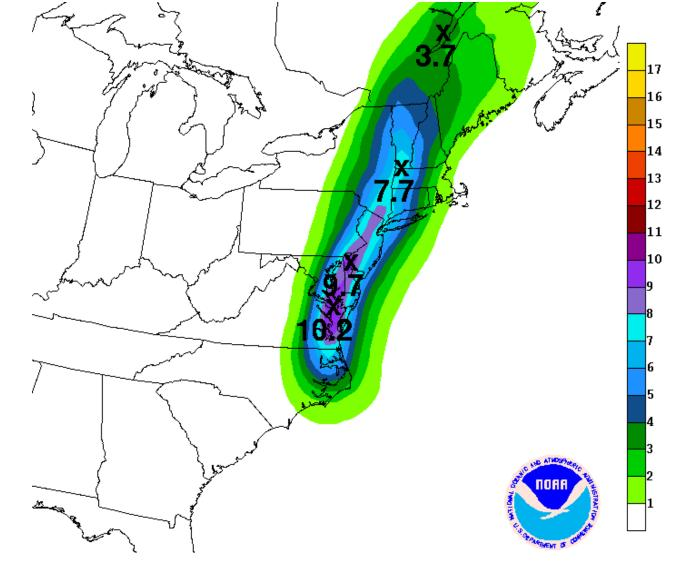
Actions → Now What?

Limiting Factors → What's the Gap?

### What is critical information?



# Precision vs Accuracy



### **Data vs Information**



### Know your audience



### Understand their decisions

# The Perfect Forecast

Relaying Critical Hurricane Information

